# **RIGA FACTS & FIGURES** 2015

## TABLE OF CONTENTS

1.	GENERAL INFORMATION	.1
2.	ECONOMICS	.4
З.	TERRITORY	12



## 1. GENERAL INFORMATION

Coordinates:	56°56′51″N 24°6′23″E
Status of the city:	Since 1201
Area:	304 km <sup>2</sup>
National currency:	Euro (EUR)
Time zone:	GMT+2
Official web site of Riga City Municipality:	www.riga.lv; www.investinriga.com

Riga is the capital city of the Republic of Latvia; and it is located in the central part of Latvia on the south coast of the Gulf of Riga, on both riversides of Daugava. The city is the geographic centre of the Baltic region countries

#### Accessibility:



by plane – from 83 cities all over the world



by train – from Russia, Belorussia and Estonia



by ferry – from Germany and Sweden




by bus – from over 100 European cities

#### Population of Riga

Population (1 July 2014):	701 977	
Males:	313 143 (44,6 %)	
Females:	388 834 (55,4 %)	
Population density:	2 117 per km <sup>2</sup>	
Under working age :1	98 215 (14,0 %)	
Working age:	450 309 (64,1 %)	
Post working age:	153 453 (21,9 %)	

According to data on population, Riga is the largest city in the Baltic States and the third largest (behind Saint Petersburg and Stockholm) in the region of the Baltic Sea.

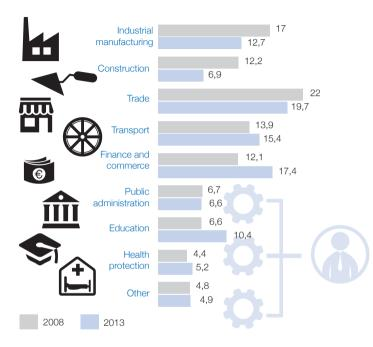
#### The proportion of different nationalities in Riga<sup>2</sup>



<sup>1</sup> The Office of Citizenship and Migration Affairs. Working age and gender structure in municipalities. Available at: http://www.pmlp.gov.lv

<sup>2</sup> The Office of Citizenship and Migration Affairs. Number of population in municipalities by nationalities. Available at: http://www.pmlp.gov.lv

#### Employment in Riga by economic activity sectors (% of total)<sup>3</sup>



#### The main planning documents of the city:

- The Sustainable Development Strategy of Riga 2030;
- The Riga Development Programme 2014 2020;
- The Riga Spatial Plan 2006 2018.

<sup>3</sup> The Riga City Council Public Report 2013.

## 2. ECONOMICS

#### Key Economic Indicators

<sup>4</sup> The Riga City Council Public Report 2013.

<sup>5</sup> The Central Statistical Bureau. Economically active statistical units. Available at: www.csb.gov.lv

<sup>6</sup> The Riga City Council Public Report 2013.

<sup>7</sup> The Central Statistical Bureau. Employees' average monthly wage. Available at: www.csb.gov.lv

Internationally the most competitive sectors of the city's economy:

- Transport and storage sector;
- Manufacturing of wood and cork products;
- Production of food and beverages;
- Computer, electronic, electric and optical equipment production and information and communication technologies;
- Construction sector;
- Mechanical engineering and metal working sector;
- Tourism

#### Transport and Logistics FREEPORT OF RIGA

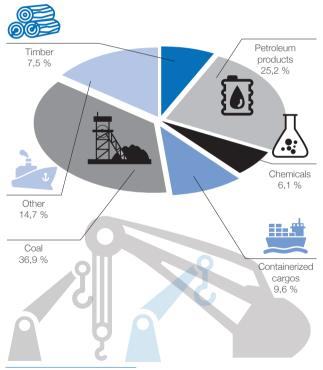
#### Key facts and numbers:

- 15 km along both banks of the river Daugava;
- Total area: 6 348 ha;
- Open for sailing throughout the whole year;
- Status of free economic zone;
- Total length of piers 18.2 km;
- Maximum depth at piers 14.5 m;
- Warehouse area 370 979 m<sup>2</sup>;
- Cargo storage area capacity 1 926 362 m<sup>2</sup>;
- Cargo handling capacity 58.2 million tons/year;
- Freezer facility capacity 25 500 t;
- Oil reservoir capacity 665 063 m<sup>3</sup>;
- The largest port in the Baltic States in 2013 by cargo turnover – 35.5 million tons;
- Ship visits in 2013 3 850;
- Up to 77 % of cargo turnover in the Freeport of Riga consist of transit cargos sent to or received from the

Commonwealth of Independent States (CIS);

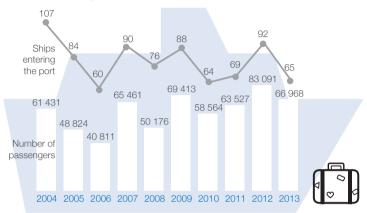
- 34 stevedoring companies and 27 shipping agents operate successfully in the Freeport of Riga;
- The main cargos are containers.8

The structure of transhipped cargo in January - August 2014



8 The Authority of Freeport of Riga. Available at: www.rop.lv

Number of entering cruise ships and passengers in the Freeport of Riga

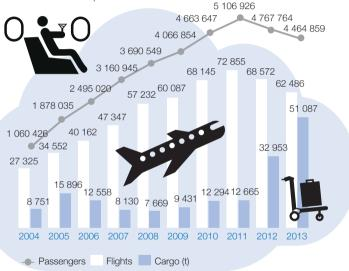


#### The number of ferry passengers 370 261 in the Freeport of Riga 444 769 360 211 416 000 388 768 327 622 280 974 Entering 271 831 Departing 206 438 196 483 158 700 152 315 158 700 80 589 53 891 53 651 50 828 45 043 2004 2005 2006 2007 2008 2009 2010 2011 2012 2013

### RIGA INTERNATIONAL AIRPORT

The most competitive airport in Europe in 2013 (according to the annual report of the Air Transport Research Society).<sup>9</sup>





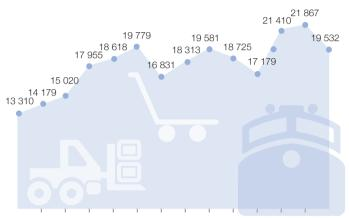
The average share of transit passengers – 9 %, the amount of transit/ transfer passengers – 36.8 %.

<sup>9</sup> SJSC RIGA International Airport: www.riga-airport.com

#### LATVIAN RAILWAY

Railway connections with Russia, Belarus and Estonia.

Freight turnover in railway transport (million t/km)<sup>10</sup>



2000 2001 2002 2003 2004 2005 2006 2007 2008 2009 2010 2011 2012 2013

#### The volume of transported freight (thousand tons):11

	Total	incl. via ports	
2009	53 679	45 117	
2010	49 164	39 056	
2011	59 385	59 385 47 738   60 601 49 035	
2012	60 601		
2013	55 831	45 240	

<sup>10</sup> The Central Statistical Bureau. Cargo transport by railroad. Available at: www.csb.gov.lv

11 SJSC "Latvijas dzelzceļš": www.ldz.lv

In 2013 the number of passenger in railway transportation reached 729 million passengers/km; that is four million passengers/km more than the previous year.<sup>12</sup>

#### Road freight transport

Road freight transport makes approximately 29 % of the total freight transport volume in the country and in 2013 more than 80 % of road freight transport was particularly domestic road transportations.



#### Road freight transport (thousand tons)13

#### Tourism

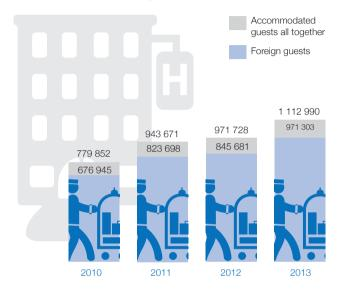
- Number of accommodation places: 115;
- Number of beds: 13 187;
- The occupancy of hotel beds: 64.1 %;
- In 2013 the majority of tourists came from Russia, Lithuania, Sweden, Estonia, Germany and Norway.<sup>14</sup>

<sup>12</sup> The Ministry of Transport of the Republic of Latvia. Passenger circulation of railway transport in the first quarter of 2014. Available at: www.sam.gov.lv

<sup>13</sup> Central Statistical Bureau. Cargo transport by railroad. Available at: www.csb.gov.lv

<sup>14</sup> The Central Statistics Bureau. Hotels and other accommodation places. Available at: www.csb.gov.lv

Number of tourists accommodated in hotels and other accommodation places in Riga 2009 - 2013<sup>15</sup>



The Riga Tourism Development Bureau, more commonly known by its tourism brand name "Live Riga", is the main promoter and developer of the tourism in Riga. The Bureau works on promoting and marketing tourism possibilities of Riga abroad, bringing together almost 200 different companies and creating image of Riga as recognizable tourism destination.

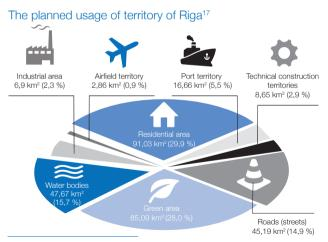
<sup>15</sup> The Central Statistics Bureau. Hotels and other accommodation places. Available at: www.csb.gov.lv

#### Education<sup>16</sup>

Universities and colleges	46	
Number of students	77 000	
Number of foreign students	5 %	

## 3. TERRITORY

The environmental accessibility: 39 % natural landscapes, 16 % of them are water bodies and 23 % are green areas. The total green area of the city – 85.09 km<sup>2</sup>.



- 16 The overview of the educational institutions in 2012/2013 school year. The Education, Culture and Sports Department of the Riga City Council. Available at: www.iksd.riga.lv
- 17 The Spatial Plan of Riga for 2006 2018 with amendments. Explanatory memorandum.



Amatu street 4, Riga, LV-1050, Latvia Telephone: +371 67012947 pad@riga.lv www.rdpad.lv

@rdpadRDPilse

RDPilsetasattistibasdepartaments