# RICA



# TABLE OF CONTENTS

GENERAL INFORMATION	2
CLIMATE	3
TERRITORY	4
POPULATION	6
EDUCATION AND CULTURE	10
BUSINESS	12
TRANSPORTS	14
INFORMATION TECHNOLOGY	16
INVESTMENTS	17

Stockholm 550 km

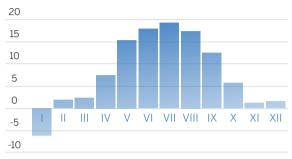


# **GENERAL INFORMATION**

Area:	304 km²
Time zone:	GMT+2
Accessibility:	By plane – from more than 80 cities all over the world By train – from Russia, Belorussia and Estonia By ferry – from Sweden By bus – from more than 100 European cities
Population (2016):	639.6 thousand
Share of economically active population (2016):	71.2 %
The average monthly gross wages and salaries (2016):	949 EUR
Unemployment rate (2016):	4.8 %
National currency:	Euro (EUR)
Number of enterprises (2015):	71 465
Number of newly established enterprises (2016):	6 3 0 5
The largest sectors of the economy based on the number of enterprises (2015):	Services (32 064) Trade (15 016) Construction (4 783) Manufacturing (3 994)
Non-financial investments (2015):	2 534.3 million EUR
Accumulated foreign direct investment in share capital of companies (2015):	5 789.7 billion EUR
World Bank Doing Business 2017 rating of Latvia:	14th place among world countries 6th place among the member state of the European Union
Standard & Poor's credit rating of Riga (2016):	BBB+/A-2
Climate:	Average temperature in summer months does not exceed 20 °C Average temperature in winter months is not lower than 0 °C
Information about Riga:	www.riga.lv www.investeriga.lv

### **CLIMATE**

### The average air temperature in Riga, 2016<sup>1</sup>



### The number of days with precipitations in Riga, 2016<sup>2</sup>



### Sunshine hours in Riga in 2016<sup>3</sup>



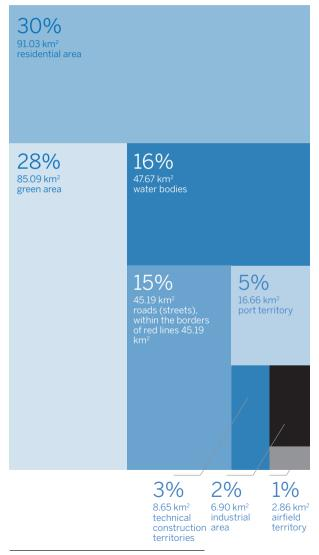
Central Statistical Bureau. Available: www.csb.gov.lv

<sup>&</sup>lt;sup>2</sup> Central Statistical Bureau. Available: www.csb.gov.lv

<sup>3</sup> Central Statistical Bureau. Available: www.csb.gov.lv

### **TERRITORY**

The planned usage of territory of Riga<sup>4</sup>



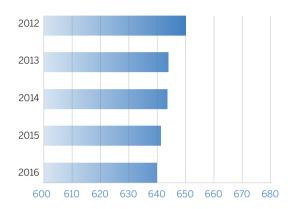
The Spatial Plan of Riga for 2006 – 2018 with amendments. Explanatory memorandum

The total area of the city is 304 km<sup>2</sup>; and it is divided into six districts that, in turn, are sub-divided into 58 neighbourhoods

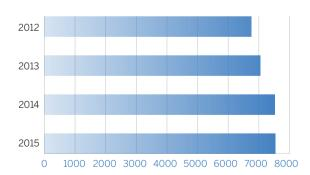
The terrain of Riga is mostly flat and gently sloping, and its relative height is 1-11 m above the sea level. Judging by the size of the green area, Riga can be considered as one of the greenest capital cities in Europe. There are large variety of green areas in Riga – parks, forest areas and forest parks, squares, courtyards, boulevards, etc. The green area of the city consists of 29 parks, 10 large forest areas and parks, 24 cemeteries and 66 squares. Daugava – the largest river of Latvia runs through the city, as well as several smaller rivers. 9 lakes and ponds are located in the territory of Riga.

### **POPULATION**

### The number of permanent residents in Riga<sup>5</sup>



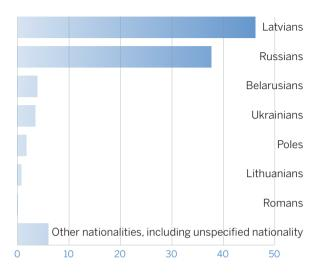
### Number of new-borns in Riga<sup>6</sup>



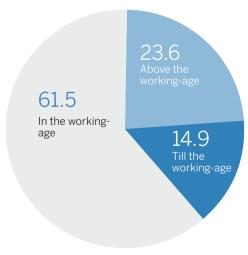
<sup>&</sup>lt;sup>5</sup> Central Statistical Bureau. Available: www.csb.gov.lv

<sup>6</sup> Central Statistical Bureau. Available: www.csb.gov.lv

### The proportion of nationalities in Riga, 2016<sup>7</sup>



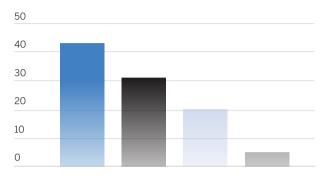
The proportion of population till the working-age, in the working-age and above the working-age groups in Riga, 2016<sup>8</sup>



<sup>7</sup> Central Statistical Bureau. Available: www.csb.gov.lv

<sup>8</sup> Central Statistical Bureau. Available: www.csb.gov.lv

# Level of education of economically active population of Riga in 2016, share %9



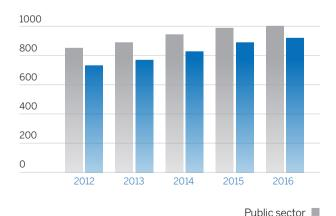
Higher education

Vocational education or professional secondary education  $\ lacktriangledown$ 

General secondary education

Basic education or less than basic education

### Average monthly wages and salaries, EUR<sup>10</sup>

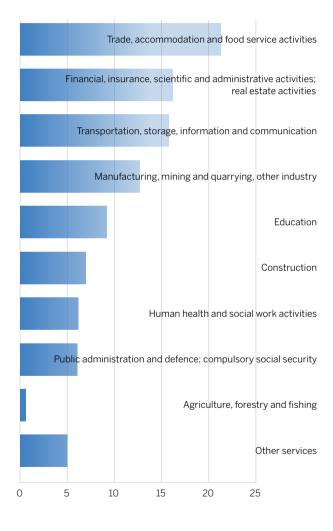


Private sector

<sup>9</sup> Central Statistical Bureau. Available: www.csb.gov.lv

<sup>10</sup> Central Statistical Bureau. Available: www.csb.gov.lv

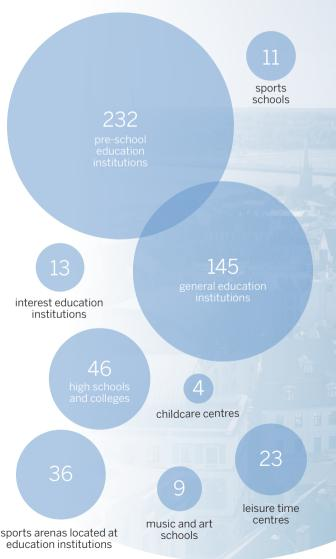
Employed by economic activity (NACE Rev. 2.), on average per year (time period – 2010-2016), share %11



<sup>11</sup> Central Statistical Bureau. Available: www.csb.gov.lv

## **EDUCATION AND CULTURE**





The Education, Culture and Sports Department of the Riga City Council. Available: http://dati.e-skola.lv/lv/izglitibas-iestades/skolas

### The largest culture events in Riga in 2017<sup>13</sup> 08.-14.05. Riga Restaurant Week in spring 13.-14.05. Lattelecom marathon 20.05 Museum Night 08.06.-18.06. Riga Opera Festival 22.06 Midsummer Fair in Dome Square in the Old Town 23.06.-24.06. Midsummer Night celebration in 11th November Embankment and in Dzeguzkalns 16.07.-23.07. **European Chorus Games** 28.06,-02.07. Jazz music festival Rigas Ritmi 18.08.-20.08. Riga City Festival 09.09. Contemporary culture forum White Night 2017 09.-15.10. Riga Restaurant Week in autumn 17.11.-19.11. Staro Riga Light Festival 26.11.-06.01. Christmas markets in Riga 09.12.-08.01. Festival of environmental objects Path of

15.12.-29.12.

Arts students' exhibition Jarmarka

Christmas Spruces

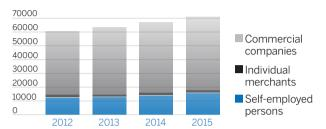
31.12.

Celebration of New Year Eve in Riga, in 11th November Embankment

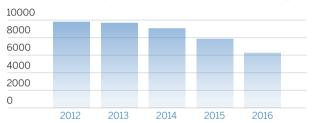
The Education, Culture and Sports Department of the Riga City Council. Available: www.kultura.riga.lv/public/31285.html The Tourism Department of the Investment and Development Agency of Latvia. Available: www.latvia.travel

### **BUSINESS**

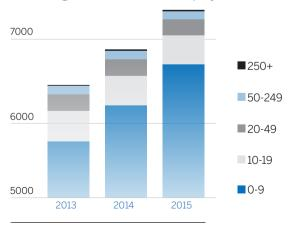
### Economically active statistical units in Riga<sup>14</sup>



### Number of newly established enterprises in Riga<sup>15</sup>



# Economically active enterprises in Riga by size group according to the number of employees<sup>16</sup>



<sup>14</sup> Central Statistical Bureau. Available: www.csb.gov.lv

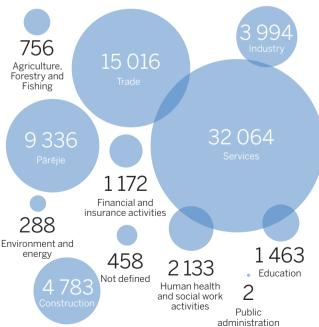
Lursoft statistics. Available: www.lursoft.lv

<sup>16</sup> Central Statistical Bureau. Available: www.csb.gov.lv

# List of the largest enterprises by turnover (million EUR) in Riga in 2015<sup>17</sup>

1	LLC URALCHEM Trading	1133
2	LLC RIMI LATVIA	785
3	JSC Latvenergo	521
4	LLC ORLEN Latvija	460
5	JSC Latvijas Gāze	445
6	LLC NESTE LATVIJA	407
7	JSC ELKO GRUPA	368
8	LLC Circle K Latvia	358
9	LLC LDZ CARGO	333
10	LLC TransBaltic OIL	318

# Economically active enterprises in Riga by main kind of activity (NACE Rev. 2) in 2015<sup>18</sup>



Lursoft statistics. Available: www.lursoft.lv

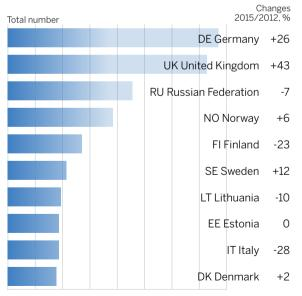
<sup>18</sup> Central Statistical Bureau. Available: www.csb.gov.lv

### **TRANSPORT**

# Cargo, flights and passengers at the Riga International Airport<sup>19</sup>

	2012	2013	2014	2015	2016
Cargo (tons)	32 953	53 540	32 984	18 863	19 759
Flights	68 572	67 407	65 819	68 078	68 061
Passengers (million)	4.77	4.79	4.81	5.16	5.40

# Passenger arrivals and departures at the airport Riga by country in year 2015 (top 10 destinations<sup>20</sup>)<sup>21</sup>



0 100000 200000 300000 400000 500000 600000 700000 800000

<sup>19</sup> Riga International Airport. Available: www.riga-airport.com

Passenger departures - according to the first point of landing, passenger arrivals - according to the last point of departure

<sup>&</sup>lt;sup>21</sup> Central Statistical Bureau. Available: www.csb.gov.lv

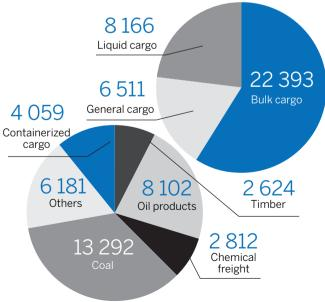
### Passengers served in the Port of Riga<sup>22</sup>

	2012	2013	2014	2015	2016
Number of ships entering the port	92	65	57	64	62
Number of passengers of cruise ships	83 091	66 968	59 520	69 164	68 500
Number of passengers of ferries	731 935	770 697	677 025	457 079	-

### Cargo handled in the Port of Riga<sup>23</sup>

	2012	2013	2014	2015
Number of ships served	3 956	3 850	3 797	3 587
Turnover of ships (thousand tons)	36 051	35 466	41 080	40 055





<sup>&</sup>lt;sup>22</sup> Freeport of Riga. Available: www.rop.lv

<sup>&</sup>lt;sup>23</sup> Freeport of Riga. Available: www.rop.lv

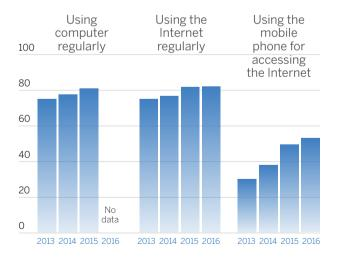
<sup>24</sup> Freeport of Riga. Available: www.rop.lv

### INFORMATION TECHNOLOGY

According to the assessments carried out by the company Akamai in 2016, Latvia has 7th fastest Internet in the world (5th place among European countries and 1st place among Baltic States) – the average Internet speed in Latvia was 17.5 Mbps, while the world average speed is only 6.1 Mbps.<sup>25</sup>

In 2014 Riga became the capital city of free wireless Internet in Europe (taking into account the number of free Wi-Fi points on one km2 and the number of citizens) and also maintained this status in 2015, overcoming all other 27 EU capital cities. On average, in Riga one Lattelecom free Wi-Fi connection point is available for 750 people and three Wi-Fi points on one square kilometre.<sup>26</sup>

# Usage of computers and the Internet among citizens of Riga<sup>27</sup>



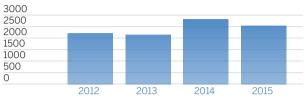
Akamai`s [state of the internet]. Q2 2016 Report. Available: www.akamai.com/ us/en/multimedia/documents/state-of-the-internet/akamai-state-of-theinternet-connectivity-report-q2-2016.pdf

<sup>&</sup>lt;sup>26</sup> Information of Lattelecom. Available: www.lattelecom.lv

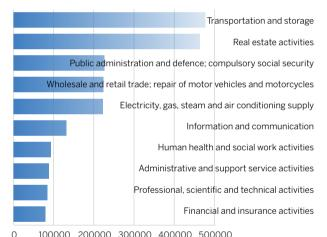
<sup>&</sup>lt;sup>27</sup> Central Statistical Bureau. Available: www.csb.gov.lv

### **INVESTMENTS**

Non-financial investments in Riga (at constant prices of 2015, million EUR)<sup>28</sup>

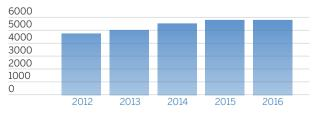


Non-financial investments in Riga by main kind of activity (at current prices, thousand EUR)<sup>29</sup>



Assumulated foreign direct investments in cha

Accumulated foreign direct investments in share capital of companies registered in Riga (billion EUR)<sup>30</sup>



<sup>&</sup>lt;sup>28</sup> Central Statistical Bureau. Available: www.csb.gov.lv

<sup>&</sup>lt;sup>29</sup> Central Statistical Bureau. Available: www.csb.gov.lv

<sup>30</sup> Lursoft statistics in the Riga Strategy Monitoring System. Available: www.sus. lv/lv/2-ekonomika-un-finanses/23-investicijas

### Sister Cities of Riga

TallinN (EST) Stockholm (SE)
Tartu (EST) Norrkoping (SE)
Aalborg (DK)
Vilnius (LT)
Rostock (DE)
Brēmene (DE)
Warsaw (PL)

Brockholm (SE)
Amrk
Amst
Amst
Brewne (DE)
Bordea

• Dallas (USA)

Santiago (CL) •





### RĪGAS DOMES PILSĒTAS ATTĪSTĪBAS DEPARTAMENTS

The Riga City Council City Development Department Amatu street 4, Riga, LV-1050, Latvia www.rdpad.lv pad@riga.lv (+371) 67 012 947





